# THE NATIONAL ACADEMIES PRESS

This PDF is available at http://nap.edu/11781



| Plans and Practices for Groundwater Protection<br>at the Los Alamon National Laboratory<br>—Interim Status Report— |  |
|--------------------------------------------------------------------------------------------------------------------|--|
| Continuine for the Tachnice Knownesset of Environmental Programs<br>at the Line Materia Stational Libertury        |  |
| Nuclear and Kadasim Yushin Novel<br>Division of Earth and Life Nodes                                               |  |
| NARONAL RESARCH COLINGL<br>IT IN WORK COMMIT                                                                       |  |
| Tritt HellCover, ACADemist HESS<br>Healwayse, S.C.<br>www.sag.adv                                                  |  |
|                                                                                                                    |  |
|                                                                                                                    |  |
|                                                                                                                    |  |

Plans and Practices for Groundwater Protection at the Los Alamos National Laboratory: Interim Status Report

#### DETAILS

42 pages | 8.5 x 11 | PAPERBACK ISBN 978-0-309-10391-6 | DOI 10.17226/11781

#### AUTHORS

**BUY THIS BOOK** 

Committee for the Technical Assessment of Environmental Programs at the Los Alamos National Laboratory, National Research Council

#### FIND RELATED TITLES

#### Visit the National Academies Press at NAP.edu and login or register to get:

- Access to free PDF downloads of thousands of scientific reports
- 10% off the price of print titles
- Email or social media notifications of new titles related to your interests
- Special offers and discounts



Distribution, posting, or copying of this PDF is strictly prohibited without written permission of the National Academies Press. (Request Permission) Unless otherwise indicated, all materials in this PDF are copyrighted by the National Academy of Sciences.

Copyright © National Academy of Sciences. All rights reserved.

## Plans and Practices for Groundwater Protection at the Los Alamos National Laboratory —Interim Status Report—

Committee for the Technical Assessment of Environmental Programs at the Los Alamos National Laboratory

> Nuclear and Radiation Studies Board Division of Earth and Life Studies

NATIONAL RESEARCH COUNCIL OF THE NATIONAL ACADEMIES

THE NATIONAL ACADEMIES PRESS Washington, D.C. **www.nap.edu** 

Copyright National Academy of Sciences. All rights reserved.

NOTICE: The project that is the subject of this report was approved by the Governing Board of the National Research Council, whose members are drawn from the councils of the National Academy of Sciences, the National Academy of Engineering, and the Institute of Medicine. The members of the committee responsible for the report were chosen for their special competences and with regard for appropriate balance.

This study was supported by U.S. Department of Energy, Office of Environmental Management contract #DE-FC01-04EW07022. Any opinions, findings, conclusions, or recommendations expressed in this publication are those of the author(s) and do not necessarily reflect the views of the organizations or agencies that provided support for the project.

| International Standard Book Number-10 | 0-309-10391-6 (Book)     |
|---------------------------------------|--------------------------|
| International Standard Book Number-13 | 978-0-309-10391-6 (Book) |
| International Standard Book Number-10 | 0-309-66726-7 (PDF)      |
| International Standard Book Number-13 | 978-0-309-66726-5 (PDF)  |

Additional copies of this report are available from the National Academies Press, 500 Fifth Street, N.W., Lockbox 285, Washington, DC 20055; (800) 624-6242 or (202) 334-3313 (in the Washington metropolitan area); Internet, http://www.nap.edu.

Copyright 2006 by the National Academy of Sciences. All rights reserved.

Printed in the United States of America.

## THE NATIONAL ACADEMIES

Advisers to the Nation on Science, Engineering, and Medicine

The **National Academy of Sciences** is a private, nonprofit, self-perpetuating society of distinguished scholars engaged in scientific and engineering research, dedicated to the furtherance of science and technology and to their use for the general welfare. Upon the authority of the charter granted to it by the Congress in 1863, the Academy has a mandate that requires it to advise the federal government on scientific and technical matters. Dr. Ralph J. Cicerone is president of the National Academy of Sciences.

The **National Academy of Engineering** was established in 1964, under the charter of the National Academy of Sciences, as a parallel organization of outstanding engineers. It is autonomous in its administration and in the selection of its members, sharing with the National Academy of Sciences the responsibility for advising the federal government. The National Academy of Engineering also sponsors engineering programs aimed at meeting national needs, encourages education and research, and recognizes the superior achievements of engineers. Dr. Wm. A. Wulf is president of the National Academy of Engineering.

The **Institute of Medicine** was established in 1970 by the National Academy of Sciences to secure the services of eminent members of appropriate professions in the examination of policy matters pertaining to the health of the public. The Institute acts under the responsibility given to the National Academy of Sciences by its congressional charter to be an adviser to the federal government and, upon its own initiative, to identify issues of medical care, research, and education. Dr. Harvey V. Fineberg is president of the Institute of Medicine.

The **National Research Council** was organized by the National Academy of Sciences in 1916 to associate the broad community of science and technology with the Academy's purposes of furthering knowledge and advising the federal government. Functioning in accordance with general policies determined by the Academy, the Council has become the principal operating agency of both the National Academy of Sciences and the National Academy of Engineering in providing services to the government, the public, and the scientific and engineering communities. The Council is administered jointly by both Academies and the Institute of Medicine. Dr. Ralph J. Cicerone and Dr. Wm. A. Wulf are chair and vice chair, respectively, of the National Research Council.

www.national-academies.org

#### COMMITTEE FOR THE TECHNICAL ASSESSMENT OF ENVIRONMENTAL PROGRAMS AT THE LOS ALAMOS NATIONAL LABORATORY

LARRY W. LAKE (chairman), The University of Texas, Austin
RODNEY C. EWING (vice chairman), University of Michigan, Ann Arbor
DEANNA S. DURNFORD, Colorado State University, Fort Collins
ROLF U. HALDEN, Johns Hopkins Bloomberg School of Public Health, Baltimore, Maryland
INEZ HUA, Purdue University, West Lafayette, Indiana
ANNIE B. KERSTING, Lawrence Livermore National Laboratory, Livermore, California
ANTHONY J. KNEPP, YAHSGS, LLC, Richland, Washington
CHRISTOPHER J. MURRAY, Pacific Northwest National Laboratory, Richland, Washington
KENNETH A. RAINWATER, Texas Tech University, Lubbock
ARTHUR W. RAY, Wiley Environmental Strategies, Columbia, Maryland
JOHN R. SMITH, Alcoa Inc., Alcoa Center, Pennsylvania

#### NUCLEAR AND RADIATION STUDIES BOARD LIAISON

WARREN F. MILLER, Texas A & M University, Albuquerque, New Mexico

Staff

JOHN R. WILEY, Study Director TONI GREENLEAF, Financial and Administrative Associate COURTNEY GIBBS, Senior Program Assistant JAMES YATES, JR., Office Assistant

#### NUCLEAR AND RADIATION STUDIES BOARD

RICHARD A. MESERVE (chairman), Carnegie Institution, Washington, DC

S. JAMES ADELSTEIN (*vice chairman*), Harvard Medical School, Boston, Massachusetts

- HAROLD L. BECK, Department of Energy Environmental Laboratory (retired), New York City, New York
- JOEL S. BEDFORD, Colorado State University, Fort Collins

ROBERT M. BERNERO, U.S. Nuclear Regulatory Commission (retired), Gaithersburg, Maryland

SUE B. CLARK, Washington State University, Pullman

ALLEN G. CROFF, Oak Ridge National Laboratory (retired), Oak Ridge, Tennessee

DAVID E. DANIEL, The University of Texas at Dallas

SARAH C. DARBY, Clinical Trial Service Unit (CTSU), Oxford, United Kingdom RODNEY C. EWING, University of Michigan, Ann Arbor

ROGER L. HAGENGRUBER, University of New Mexico, Albuquerque

DANIEL KREWSKI, University of Ottawa, Ontario, Canada

KLAUS KÜHN, Technische Universität Clausthal, Clausthal-Zellerfeld, Germany

SUSAN M. LANGHORST, Washington University, St. Louis, Missouri

NIKOLAY P. LAVEROV, Russian Academy of Sciences, Moscow

MILTON LEVENSON, Bechtel International (retired), Menlo Park, California

C. CLIFTON LING, Memorial Hospital, New York City, New York

PAUL A. LOCKE, Johns Hopkins Bloomberg School of Public Health, Baltimore, Maryland

WARREN F. MILLER, Texas A & M University, Albuquerque, New Mexico

ANDREW M. SESSLER, E.O. Lawrence Berkeley National Laboratory, Berkeley, California

ATSUYUKI SUZUKI, Nuclear Safety Commission of Japan, Tokyo

JOHN C. VILLFORTH, Food and Drug Law Institute (retired), Gaithersburg, Maryland

PAUL L. ZIEMER, Purdue University (retired), West Lafayette, Indiana

#### Staff

KEVIN D. CROWLEY, Board Director

EVAN B. DOUPLE, Scholar

**RICK JOSTES, Senior Program Officer** 

MICAH D. LOWENTHAL, Senior Program Officer

JOHN R. WILEY, Senior Program Officer

NAOKO ISHIBE, Program Officer

TONI GREENLEAF, Administrative and Financial Associate

LAURA D. LLANOS, Administrative and Financial Associate

COURTNEY GIBBS, Senior Program Assistant

MARILI ULLOA, Senior Program Assistant

JAMES YATES, JR., Office Assistant

### Reviewers

This report has been reviewed in draft form by persons chosen for their diverse perspectives and technical expertise in accordance with procedures approved by the National Research Council's Report Review Committee. The purposes of this review are to provide candid and critical comments that will assist the institution in making the published report as sound as possible and to ensure that the report meets institutional standards of objectivity, evidence, and responsiveness to the study charge. The review comments and draft manuscript remain confidential to protect the integrity of the deliberative process. We wish to thank the following for their participation in the review of this report:

Jean M. Bahr, University of Wisconsin-Madison Sue B. Clark, Washington State University, Pullman James R. Cook, Savannah River National Laboratory, Aiken, South Carolina Werner Lutze, Catholic University of America, Washington, DC Bruce M.Thomson, University of New Mexico, Albuquerque

Although the reviewers listed above have provided many constructive comments and suggestions, they were not asked to endorse, nor did they see the final draft of the report before its release. The review of this report was overseen by Lloyd A. Duscha, Deputy Director of Engineering and Construction, U.S. Army Corps of Engineers (retired). Appointed by the National Research Council, he was responsible for making certain that an independent examination of this report was carried out in accordance with institutional procedures and that all review comments were carefully considered. Responsibility for the final content of this report rests entirely with the authoring committee and the National Research Council. Plans and Practices for Groundwater Protection at the Los Alamos National Laboratory: Interim Status Report

## Contents

| PURPOSE OF THIS REPORT                               | 1  |
|------------------------------------------------------|----|
| INTRODUCTION                                         | 1  |
| THE COMMITTEE'S TASK                                 | 3  |
| CHALLENGES CONFRONTING LANL'S GROUNDWATER PROTECTION |    |
| PROGRAM                                              | 5  |
| STATUS OF THIS STUDY                                 | 7  |
| SUMMARY OF TECHNICAL INFORMATION PRESENTED TO THE    |    |
| COMMITTEE                                            | 12 |
| FUTURE PLANS FOR THIS STUDY                          | 24 |
| REFERENCES                                           | 25 |
| APPENDIXES                                           |    |
| A Presentations to the Committee                     | 28 |
| B Committee Biographies                              | 31 |

#### **PURPOSE OF THIS REPORT**

At the outset of this study its sponsor, the U.S. Department of Energy (DOE), requested a brief status report about midway through the project. The report would summarize the committee's information-gathering activities and identify issues within the scope of its task that have risen to the committee's attention. After holding three meetings that essentially finished the information-gathering phase of the project, the committee wrote this interim status report to meet DOE's request. The project is scheduled to be completed in May 2007, with a final report that presents the committee's findings and recommendations. No findings or recommendations are presented in this interim report.

#### **INTRODUCTION**

Discharges of wastes from activities associated with the federal government's Los Alamos site in northern New Mexico (see Figure 1) began during the Manhattan Project in 1943. Now designated the Los Alamos National Laboratory (LANL), the site is operated by Los Alamos National Security LLC<sup>1</sup> under contract to the National Nuclear Security Administration (NNSA) of DOE. Through past and ongoing investigations, radioactive and chemical contaminants have been detected in parts of the complex system of groundwater beneath the site. Effective protection of groundwater is important for LANL's continuing operations.

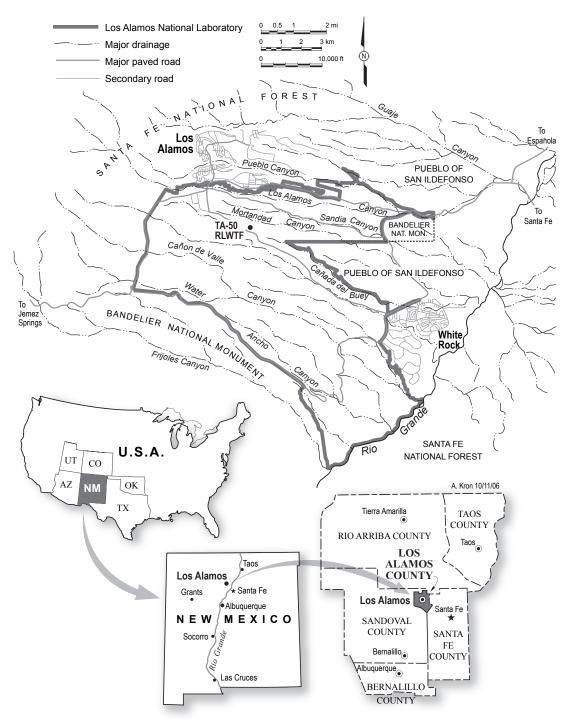
Seven of Los Alamos County's 12 drinking water supply wells are located on the LANL site. Water from one of these wells is known to be contaminated with limited but detectable levels of tritium and perchlorate. Slightly elevated concentrations of contaminants have also been observed in a group of springs near the site. Some contamination from the laboratory has been carried by stormwater runoff into the Rio Grande River, which provides water to parts of New Mexico.

Under authority of the U.S. Environmental Protection Agency (EPA), the State of New Mexico regulates protection of its water resources through the New Mexico Environment Department (NMED). NMED has recently issued an Order on Consent for Los Alamos National Laboratory<sup>2</sup> that establishes schedules for additional investigations that will lead to a corrective action decision under the order. New Mexico citizens and citizens' groups are also actively involved in environmental issues at LANL. The Pueblo de San Ildefonso is located down gradient of the site, and its people have a long-term interest in the quality of groundwater.<sup>3</sup>

<sup>&</sup>lt;sup>1</sup> Los Alamos National Security LLC is a consortium of Bechtel, the University of California, BWX Technologies, and Washington Group International. After competitive bidding, DOE selected this consortium to operate LANL in December 2005, and the transition was completed in June 2006. See http://lansllc.com/.

<sup>&</sup>lt;sup>2</sup> Usually referred to as the Consent Order. This legally binding agreement among NMED, DOE, and the University of California was signed on March 1, 2005.

<sup>&</sup>lt;sup>3</sup> The Pueblo de San Ildefonso is a federally recognized Native American tribal government—one of nineteen pueblos still in existence in New Mexico and one of five Tewa-speaking tribes. The Pueblo's 30,271-acre reservation (i.e., Tribal Trust Lands) is located in north central New Mexico adjacent to the LANL site (see Figure 1).



Source: Andrea Kron, LANL

FIGURE 1 Location of Los Alamos National Laboratory in Northern New Mexico. The site is traversed by numerous canyons, such as Mortandad Canyon, which has been studied extensively. Groundwater flow is generally from west to east toward Pueblo de San Ildefonso lands and the Rio Grande. The Radioactive Liquid Waste Treatment Facility in TA-50 is the only location where liquid radioactive waste continues to be discharged to the environment.

#### Plans and Practices for Groundwater Protection – Interim Report

The study described in this interim report is funded by the DOE Office of Environmental Management, which turned to the National Academies for technical advice and recommendations regarding several aspects of LANL's groundwater protection program. The Los Alamos site office of NNSA is the DOE liaison for the study. Results of the study are expected to provide guidance and impetus for dialogue and agreement among DOE, LANL, NMED, and other stakeholders on a focused, costeffective program for protecting the groundwater in and around the site.

#### THE COMMITTEE'S TASK

The statement of task for this study is shown in Sidebar 1. The first two subsets of tasks direct the committee to provide answers to questions regarding LANL's knowledge of potential sources of groundwater contamination and aspects of its monitoring program. The committee's final report will address these questions and provide recommendations as requested in the last portion of the task statement.

LANL's presentations to the committee have paraphrased portions of the task statement to emphasize issues of greatest interest to DOE, as follow (Dewart, 2006):

- Do we [LANL] understand and have we controlled our sources of groundwater contamination?
- Are we adequately addressing issues of groundwater data quality?
- Is our groundwater monitoring approach effective in identifying contaminants that may migrate at unacceptable levels to public receptor locations?

Further, LANL is legally bound to meet milestones specified in the Consent Order with NMED (see Sidebar 2), which requires the laboratory to evaluate and remediate, as necessary, contamination in the groundwater by about 2015. The laboratory is therefore seeking advice on whether its current technical approaches are sufficient to accomplish this work.

At the study's beginning the committee recognized that water is a precious resource in northern New Mexico, and citizens of that state are very concerned that their water supplies be protected. The LANL site itself is located on lands historically occupied by Native Americans and immediately adjacent to several active pueblos. While confining its deliberations to technical issues, the committee included citizens' concerns in its information gathering and will be mindful of such concerns as it develops its final report.

#### Sidebar 1 Statement of Task

This study will focus on specific scientific and technical issues related to groundwater monitoring and contamination migration at LANL as follow:

1. General review of groundwater protection at LANL:

What is the state of the laboratory's understanding of the major sources of groundwater contamination originating from laboratory operations and have technically sound measures to control them been implemented?

Have potential sources of non-laboratory groundwater contamination been identified? Have the potential impacts of this contamination on corrective-action decision making been assessed?

Does the laboratory's interim groundwater monitoring plan follow good scientific practices? Is it adequate to provide for the early identification and response to potential environmental impacts from the laboratory?

Is the scope of groundwater monitoring at the laboratory sufficient to provide data needed for remediation decision making? If not, what data gaps remain, and how can they be filled?

2. Specific data-quality issues:

Is the laboratory following established scientific practices in assessing the quality of its groundwater monitoring data?

Are the data (including qualifiers that describe data precision, accuracy, detection limits, and other items that aid correct interpretation and use of the data) being used appropriately in the laboratory's remediation decision making?

3. Recommendations to improve the future effectiveness of the laboratory's groundwater protection program with respect to:

Potential remedial actions for the groundwater contamination, especially for radionuclide contamination for which DOE is selfregulating; and

Monitoring for long-term stewardship.

Plans and Practices for Groundwater Protection - Interim Report

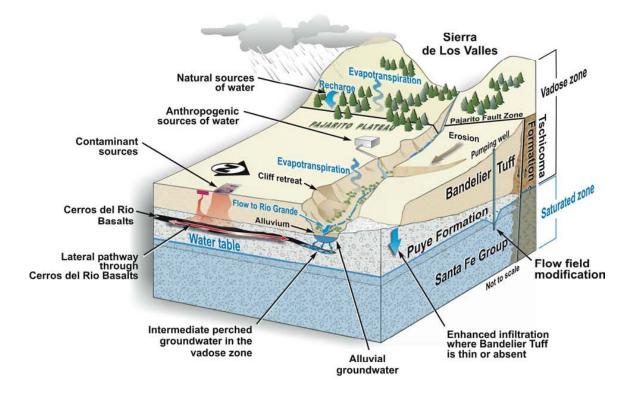
### Sidebar 2 Summary of the Order on Consent for Los Alamos National Laboratory The final order was signed March 1, 2005, by the New Mexico Environment Department, U.S. Department of Energy, and the University of California. Its purpose is to: Accelerate the pace of investigation and cleanup of the LANL facility; • • Prioritize investigation and cleanup activities; • Provide minimum investigation and reporting requirements; • Provide for cleanup requirements that meet state environmental standards: and Provide schedules for completion of remedies by about 2015. The order contains the following: Specific investigation requirements for high priority sites; General characterization requirements for sites not yet addressed under the LANL environmental restoration program; Requirements for selecting corrective actions; Methods for establishing cleanup levels; Methods and procedures for conducting corrective actions; • Reporting requirements; and • Schedule for reporting, work plan submittals, and corrective action completions. Noncompliance is subject to enforcement under the Hazardous Waste Act. Source: Bearzi (2006). Also see http://www.nmenv.state.nm.us/hwb/lanl/OrderConsent/03-01-05/Order on Consent 2-24-05.pdf.

#### CHALLENGES CONFRONTING LANL'S GROUNDWATER PROTECTION PROGRAM

Assessing groundwater contamination beneath and around LANL is challenging because of the long history and variety of wastes released at the site and the area's complex hydrogeological environment (Robinson, 2006; Vaniman, 2006). The top of the regional groundwater aquifer is typically about 1000 feet (330 meters)<sup>1</sup> below the ground surface. The regional aquifer is overlain by discontinuous intermediate aquifers and shallow "perched" groundwater in the vadose zone. These features are illustrated in Figure 2.

<sup>&</sup>lt;sup>1</sup> Most data were reported to the committee in English units, which will be used throughout this report.

#### Plans and Practices for Groundwater Protection – Interim Report



Source: Donathan Krier, LANL

FIGURE 2 Representative Geological Cross Section of the LANL Site. Alluvial material is erosional sediment, including gravels, sands, silts, and clays, that is deposited by flowing water. The materials are eroded from higher elevations in the watershed. Small zones of alluvial and intermediate-depth groundwater are referred to as "perched" because they occur in the unsaturated zone above the more laterally extensive and productive regional groundwater aquifer.

LANL has long recognized radionuclide and chemical contamination in groundwater beneath the site. Radioisotopes such as strontium-90 and tritium have been detected in the perched groundwater along with chemical contamination, including perchlorate and metals. The perched groundwater generally contains greater concentrations of contamination than the underlying regional aquifer. Although it appears that discharges from LANL are the major sources of this contamination, there are also off-site sources—for example, wastewater treatment plants near the site—that make the origins and movements of some types of contamination (e.g., nitrate) difficult to understand. In addition, LANL groundwaters contain naturally occurring constituents such as uranium and its radioactive decay products.

There are three recent developments that are challenging LANL's groundwater protection efforts and which provided impetus for this study:

- 1. The Consent Order laid out specific milestones that LANL must meet;
- 2. In fall 2005 chromium concentrations about four times greater than EPA drinking water standards were measured in the regional aquifer beneath Mortandad Canyon (see Figure 1 for the canyon's location). This level of

migration at the site; and

#### Plans and Practices for Groundwater Protection – Interim Report

3. At about the same time, the DOE Office of the Inspector General (IG) determined that the construction of many of LANL's groundwater monitoring wells did not strictly adhere to Resource Conservation and Recovery Act (RCRA) guidance.

The September 2005 IG report responded to allegations regarding wells constructed under LANL's Hydrogeologic Workplan (LANL, 1998). The allegations were that "(1) the use of mud rotary drilling methods violated RCRA; and (2) the use of muds and other drilling fluids during well construction had an adverse effect on groundwater chemistry, masking the presence of radionuclides and causing groundwater contamination data to be unreliable" (DOE, 2005, p. 2). The IG found that these allegations were partially substantiated.

LANL responded to the IG's findings with a Well Screen Analysis Report (LANL, 2005a). In that report LANL analyzed the effects of residual drilling fluids on samples taken from groundwater wells in the regional aquifer and evaluated the ability of these wells to provide representative measurements. A review of LANL's report by the EPA, however, found that:

In general, the criteria used to evaluate the representativeness of groundwater samples installed under the hydrologic characterization program *still fail* [italics added] to consider impacts that may be present following biodegradation of residual organic drilling additives and the return of oxidizing conditions. (Ford and Acree, 2006, p. 1)

The EPA report also presented nine other concerns regarding LANL's well screen analysis.

#### STATUS OF THIS STUDY

This status report was written at approximately the halfway point in the committee's study. A total of six meetings were provided in the study's schedule. Three open-session meetings have been held in the Los Alamos/Santa Fe region of New Mexico, essentially completing all of the committee's planned information-gathering activities. The three remaining meetings will allow the committee to develop its findings and recommendations and prepare its final report.

The committee was well supported in its information gathering by LANL scientists and other stakeholders who made presentations and participated in discussions during the meetings (meeting presentations are given in Appendix A). Mat Johansen of the NNSA Albuquerque Operations Office served as the committee's point of contact with DOE. Jean Dewart and Donathan Krier of the LANL Environmental Programs Directorate were especially helpful, respectively, in serving as the committee's point of contact with LANL and fulfilling the committee's many document requests.

The committee held its first meeting on March 23-24, 2006, in Santa Fe to gain a basic overview and understanding of LANL's operating history, history of waste

#### Plans and Practices for Groundwater Protection - Interim Report

discharges, geology and hydrology, and the site's technical programs for dealing with issues to be addressed by the committee. Accordingly, most presentations were made by LANL personnel. The committee also requested and received overview presentations from the Pueblo de San Ildefonso, the Northern New Mexico Citizens' Advisory Board (NNMCAB), and NMED. As in all of its information-gathering meetings, time was provided for comments from all attendees.

The committee's second meeting, May 16-17, 2006, in Santa Fe and Los Alamos, emphasized non-LANL presentations. Robert Gilkeson, a registered geologist and former LANL adviser and contractor, gave a technical critique of the LANL monitoring program. James Bearzi, Chief of the NMED Hazardous Waste Bureau, gave an overview of the Consent Order and summarized LANL groundwater issues of regulatory significance. The second day of the meeting included a visit to the Pueblo de San Ildefonso, an overview tour of portions of the LANL site, and participation in an NNMCAB Groundwater Forum meeting at the Smith Auditorium in Los Alamos. At the Forum, committee chairman Larry W. Lake described the committee's task statement and plans for conducting its study.

The committee members chose a workshop format for their third meeting, held August 14-15, 2006, in Santa Fe. The main purpose of the workshop was to conduct detailed technical discussions with LANL scientists and others to address questions developed by committee members.

#### **Workshop Plenary Session**

The term "groundwater protection" is prominent in the committee's task statement. During the closed session wrap-up of the second meeting, several members raised the question of what exactly is meant by the term. It appeared that DOE, its regulators, and public stakeholders had different views of what would constitute groundwater protection at LANL.

Accordingly, for the workshop the committee organized part of its plenary session around the questions: "What constitutes groundwater protection?" and "What should be the objectives of LANL's groundwater protection program?" Representatives from six organizations were invited to give five- to seven-minute commentaries on these questions and then participate in a question and answer session, which was open to all attendees. Invited organizations were selected by the committee to reflect a variety of viewpoints, based on their participation in the earlier meetings and advice from the NNMCAB. The viewpoints presented are summarized in Sidebar 3.

The committee will consider these views on groundwater protection in approaching its task statement for the final report. More importantly, the committee hopes that further discussion of these fundamental questions by LANL, its regulators, and public stakeholders will help promote agreement on what LANL's groundwater protection program should accomplish.

#### Plans and Practices for Groundwater Protection - Interim Report

#### Sidebar 3 Stakeholder Perspectives on Groundwater Protection

Concerned Citizens for Nuclear Safety (CCNS)

Groundwater protection is very basic and simple. It means:

- Protecting water supplies now and in the future;
- Collecting representative groundwater samples in compliance with the Clean Water Act and the Resource Conservation and Recovery Act;
- Imposing fines for facilities that are not in compliance with the law;
- Having answers to questions about where contaminants are going;
- Considering and including wastes buried in unlined pits, trenches and shafts in monitoring and remediation programs; and
- Removing sources of contamination.

<u>Department of Energy-National Nuclear Security Agency (DOE-NNSA)</u> Groundwater protection is achieved by meeting specific requirements that are spelled out in:

- The NMED Order on Consent for the Los Alamos National Laboratory;
- New Mexico Water Quality Control Commission (WQCC) regulations; and
- DOE Orders.

DOE requires maintaining groundwater quality adequate for its highest beneficial use, which DOE considers to be extraction of drinking water from the regional aquifer.

#### Environmental Protection Agency (EPA)

EPA's standards and policies for groundwater protection include the following:

- Meet appropriate cleanup standards as determined by a site-specific risk assessment. EPA standards range from 1 excess cancer in 10,000 exposed people to 1 excess cancer in one million exposed people (i.e., a risk range of  $10^{-4}$  to  $10^{-6}$ ).
- Address all exposure points from groundwater, such as groundwater to surface water, groundwater to springs, or indoor inhalation of contaminants from groundwater (e.g., radon).
- Be flexible in the cleanup standards according to usage classification of the water (e.g., residential, industrial, farming) and the natural quality of the groundwater itself.

#### New Mexico Environment Department (NMED)

What constitutes groundwater protection at LANL is specified in the:

- New Mexico Water Quality Act;
- New Mexico WQCC Regulations; and
- the Order on Consent for Los Alamos National Laboratory.

#### Plans and Practices for Groundwater Protection - Interim Report

#### Sidebar 3 continued

According to both the WQCC regulations and the Consent Order, "groundwater" means interstitial water that occurs in saturated earth material and which is capable of entering a well in sufficient amounts to be used as a water supply. The WQCC regulations include the notion of groundwater that can be "reasonably expected to be used in the future" and states that risk from a toxic pollutant must not exceed one cancer per 100,000 exposed persons. The Consent Order requires cleanup of groundwater when the lower of either WQCC standards or EPA maximium contaminant levels (MCLs) are exceeded.

#### Northern New Mexico Citizens' Advisory Board (NNMCAB)

Contamination at LANL arose in the context of ensuring the nation's nuclear security. Similar commitment and continuity in monitoring and site remediation is required, including:

- Monitoring and detecting trace-level contaminants in order to anticipate significant migrations.
- Improving flow models. (Must understand groundwater flows because the only alternative is to remove the sources, which would be very difficult.)
- Taking a very-long-term perspective, perhaps 2000 years. Such long times are unique—beyond our experience. Models that can reliably predict contaminant behavior over such times are necessary. Be prepared for surprises and incorporate uncertainty in models.
- Following a risk-informed decision process.

#### Pueblo de San Ildefonso

Land, air, and water are sacred. They must be viewed holistically, so that groundwater cannot be separated from the others. LANL occupies the ancestral domain of San Ildefonso.

- All environmental media have been contaminated by LANL activities;
- Contamination violates the sanctity of religious and cultural resources; and therefore,
- Contamination at any level is unacceptable.

#### Los Alamos National Laboratory

LANL summarized its goals for groundwater protection during the opening session of the plenary, as follow (Dewart, 2006):

- Demonstrate compliance with applicable standards and regulations;
- Protect the drinking water supplies of surrounding communities;
- Protect the quality of groundwater moving from LANL to off-site locations; and
- Protect the quality of water in springs and the Rio Grande.

#### Plans and Practices for Groundwater Protection – Interim Report

#### **Workshop Breakout Sessions**

To ensure that members' technical questions were addressed in detail, the committee organized breakout sessions on three simultaneous tracks. Three committee members led each session, and five to ten LANL scientists and other interested individuals participated in each. During the sessions, committee members heard real and useful interactions among all participants.

The three tracks for the workshop were:

- 1. Sources of contamination: location, inventory, and controls;
- 2. Flowpaths for contaminant migration in vadose and saturated zones, and their conceptual models; and
- 3. Groundwater monitoring and data quality.

While recognizing that the topics of the breakout sessions are interconnected, committee members decided that organizing their technical discussions in these three tracks would be most efficient for gathering information to address the task statement, as described below.

Track 1 focused on LANL's understanding of potential sources of groundwater contamination. The discussions addressed two subtopics of the statement of task:

What is the state of the laboratory's understanding of the major sources of groundwater contamination originating from laboratory operations and have technically sound measures to control them been implemented?

Have potential sources of non-laboratory groundwater contamination been identified? Have the potential impacts of this contamination on corrective-action decision making been assessed?

Track 2 focused on LANL's understanding of flowpaths that could transport contaminants from sources to the regional groundwater and ultimately to receptors. Two subtopics of the statement of task are directly related to how well flowpaths are understood:

Does the laboratory's interim groundwater monitoring plan follow good scientific practices? Is it adequate to provide for the early identification and response to potential environmental impacts from the laboratory?

Is the scope of groundwater monitoring at the laboratory sufficient to provide data needed for remediation decision making? If not, what data gaps remain, and how can they be filled?

Track 3 focused on data-quality issues related to judging the adequacy of LANL's groundwater monitoring program and future plans. The discussions addressed the data-quality issues in the statement of task:

Is the laboratory following established scientific practices in assessing the

#### Plans and Practices for Groundwater Protection – Interim Report

quality of its groundwater monitoring data?

Are the data (including qualifiers that describe data precision, accuracy, detection limits, and other items that aid correct interpretation and use of the data) being used appropriately in the laboratory's remediation decision making?

Discussing, comparing, and evaluating information gained in the breakouts will be a major part of the committee's work in developing its final report.

# SUMMARY OF TECHNICAL INFORMATION PRESENTED TO THE COMMITTEE

During the information-gathering portion of this study, the committee received approximately 60 reports and other written materials and heard some 25 presentations. In addition, the workshop provided eight hours of focused scientific and technical discussions. The following is a general overview of the information received. The committee does not intend this to be a full summary of the information that it will consider for its final report, nor does it reflect any assessment of the accuracy of information received.

#### **Sources of Contamination and Source Controls**

LANL is systematically investigating contaminant sources (principally liquid waste discharges and buried waste) and the nature and extent of releases under a prioritized sequence that is consistent with the Consent Order. There are uncertainties in the total amount of contaminants that were historically discharged at the site. As of October 2006 LANL had not begun groundwater remediation under the Consent Order's regulatory compliance requirements (Dewart, 2006).

Contaminant movement from its source to groundwater (or *in* groundwater, see the section on flowpaths) is determined by the chemical properties of the contaminant. LANL uses the terms "conservative" and "non-reactive" to describe contaminants that do not sorb readily onto soils or other media and therefore can move at about the same velocity as the water (i.e., they are mobile). Examples include tritium (as tritiated water), perchlorate, nitrate, chromium (as the chromate anion  $\text{CrO}_4^{2-}$ ), and high explosives (e.g., RDX).<sup>2</sup> Sorbing or "reactive" species are much less mobile, and largely remain near their source. Examples of sorbing radionuclides include strontium-90, cesium-137, and plutonium.

Transport of sorbing species by water can occur, however. Stormwater runoff and erosion after the Cerro Grande fire in spring 2000 moved considerable amounts soil and other materials, including contaminants, toward the Pueblo de San Ildefonso and the Rio Grande River (Alvarez and Arends, 2000; LANL, 2005b). Transport of plutonium

<sup>&</sup>lt;sup>2</sup> Chemically 1,3,5-trinitroperhydro-1,3,5-triazine, RDX is an explosive used in military and industrial applications. This chemical and its degradation products are typical of the high explosive residues that are found in some areas of LANL groundwater.

#### Plans and Practices for Groundwater Protection - Interim Report

colloids or plutonium sorbed onto colloids<sup>3</sup> has been discussed in the literature to explain unexpectedly long distances of plutonium migration at DOE sites, including Los Alamos and the Nevada Test Site, and around the Mayak site in Russia (Penrose et al., 1990; Kersting et al., 1999; Novikov et al., 2006).

Uranium is associated with trace minerals that occur naturally in the Los Alamos region. These minerals (zircon and apatite) have a low aqueous solubility, which results in uranium concentrations of less than about 1 part per billion (ppb) in groundwater beneath some regions of LANL. Uranium from laboratory activities from 1943 to the mid-1950s is also present and has migrated to perched intermediate zones and the regional aquifer (see Figure 2). This laboratory-origin uranium typically is at concentrations somewhat higher than 1 ppb. LANL noted that uranium is one example of a complicated case in which statistical methods coupled with knowledge of releases and co-occurrences of other mobile contaminants may be needed before a confident identification of the source of some contaminants can be made (Simmons, 2006a).

According to LANL (Dewart, 2006; Katzman, 2006), the potential for a source of contamination to affect deep groundwater is governed predominantly by:

- Size of the inventory;
- Mobility of the chemical form of the contaminant;
- Presence of an aqueous driver; and
- Subsurface stratigraphy.

Major LANL contaminant impacts on groundwater are the result of large volumes of liquid effluents released in the past. In addition to being sources of contaminants, the effluent releases increased infiltration (Rogers, 2006a). The liquid discharges that LANL considers to be significant sources of groundwater contamination are listed in Table 1 (Katzman, 2006).

Since 1994, LANL has reduced the number of locations where liquid waste is released to the environment from 141 to 21. The Radioactive Liquid Waste Treatment Facility in TA-50, which has operated since 1963, has been the only source of radioactive liquid discharges since 1986 (Rogers, 2006b). LANL presented data showing that ceasing the other discharges resulted in rapid improvement in alluvial groundwater quality for non-sorbing contaminants, as the contaminated water moved downward out of the alluvium (Rogers, 2006a). LANL indicated that alluvial water quality for the sorbing contaminants is improving more slowly (Rogers, 2006a).

There are 25 locations where solid waste has been disposed of, referred to as material disposal areas (MDAs), across the site.<sup>4</sup> The MDAs include large buried-contaminant inventories with some mobile constituents. However, they are located on dry mesa tops with little or no continuous water influx. LANL considers these MDAs less important sources than liquid outfalls. In discussions, however, NMED and other stakeholders expressed concern that ponding of rainwater in the disposal pits while they are open could provide an aqueous driver for contaminants released from the solid

<sup>&</sup>lt;sup>3</sup> In this context, colloid refers to submicrometer-size inorganic and/or organic solids that disperse and remain suspended in water.

<sup>&</sup>lt;sup>4</sup> LANL uses "material disposal area" to designate an area used any time from the beginning of operations in the early 1940s to the present for disposing of chemically and/or radioactively contaminated materials.

| Source                                                                                  | Location (see<br>Figure 1) | Operation                              | Period of<br>Operation | Constituents<br>Detected in Deep<br>Groundwater                                                     |
|-----------------------------------------------------------------------------------------|----------------------------|----------------------------------------|------------------------|-----------------------------------------------------------------------------------------------------|
| Radioactive<br>Liquid Waste<br>Treatment<br>Facility in<br>Technical Area<br>45 (TA-45) | Pueblo Canyon              | Radioactive<br>waste<br>treatment      | 1944-1964              | tritium,<br>perchlorate                                                                             |
| Omega West<br>Reactor (reactor<br>leak)                                                 | upper Los<br>Alamos Canyon | Research and isotope production        | ca. 1970-1993          | tritium                                                                                             |
| Radioactive<br>liquid waste<br>effluent                                                 | Los Alamos<br>Canyon       | Industrial<br>wastewater<br>outfall    | 1952-1986              | tritium,<br>perchlorate,<br>nitrate                                                                 |
| Power plant<br>cooling tower<br>blowdown<br>(TA-3)                                      | Sandia Canyon              | Corrosion<br>inhibitor                 | ca. 1950-1972          | chromium                                                                                            |
| High explosives<br>machining<br>outfall                                                 | Cañon de Valle             | High<br>explosive<br>machining         | 1951-1996              | high explosives,<br>volatile organic<br>compounds(?)                                                |
| Radioactive<br>Liquid Waste<br>Treatment<br>Facility<br>(TA-50)                         | Mortandad<br>Canyon        | Radioactive<br>wastewater<br>treatment | 1963-present           | tritium, nitrate,<br>perchlorate                                                                    |
| Los Alamos<br>County Bayo<br>Wastewater<br>Treatment Plant                              | Pueblo Canyon              | Sanitary<br>wastewater<br>treatment    | 1963-present           | nitrate, others(?)                                                                                  |
| Canyon<br>sediment and<br>alluvial<br>groundwater                                       | Secondary<br>sources       | NA                                     | Variable               | tritium, nitrate,<br>perchlorate,<br>chromium, high<br>explosives,<br>volatile organic<br>compounds |

# TABLE 1LANL's Current View of Liquid Releases That Are the Key Sources of DeepGroundwater Contamination

Source: Katzman (2006)

#### Plans and Practices for Groundwater Protection – Interim Report

The following highlights the workshop discussion on sources and source control:

- Birdsell et al. (2006) provided a summary report "Selected Key Liquid-Outfall Contamination Sources from LANL."
- The Birdsell et al. report was limited to mobile sources (tritium, perchlorate, nitrate, chromium). It did not include actinides or other contaminants that LANL considers to be practically immobile.
- Besides these specific "anthropogenic liquid" sources, many other potential sources of groundwater contamination exist, but their characterization is not as advanced yet.
- Mortandad Canyon is probably the best characterized area on the site. Therefore, it may provide a template for the type and extent of characterization that LANL seeks for other areas.
- Using Mortandad Canyon as an example, Birdsell et al. include a threedimensional diagram showing that most of the mass of perchlorate now resides between the canyon alluvium and the regional groundwater.
- The site has many "solid waste management units" (SWMUs) that are presumed to be small.<sup>5</sup> They may not be fully explored at this time.
- Erosion after the Cerro Grande fire affected transport of contaminants present at and near the surface.

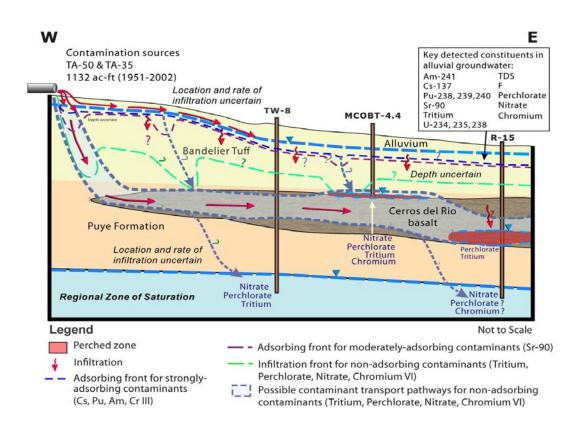
#### **Flowpaths for Contaminant Migration**

LANL considers that regional aquifer pathways are well understood at the basin and plateau scales, but predictions at the scale of individual contaminant sources are complicated by small-scale heterogeneities and anisotopy in the rock permeability. Heterogeneity refers to the general variability in the geological media, while anisotropy in the rock permeability may create a preferred direction for water movement. According to LANL, these effects, combined with the influence of municipal water supply well pumping, lead to significant uncertainty in flow path predictions at the local scale. Alluvial groundwater is a rapid lateral transport pathway for non-sorbing contaminants (Robinson, 2006).

Mortandad Canyon has been a priority for groundwater investigations because it has continued to receive discharges from the site's Radioactive Liquid Waste Treatment Facility since 1963. Most of LANL's presentations on groundwater hydrology and groundwater conceptual modeling dealt with this canyon, which is illustrated in Figure 3.

15

<sup>&</sup>lt;sup>5</sup> LANL applies the term "solid waste management unit" to any area from which DOE determines there may be a risk of release of contaminated materials, irrespective of whether the area was intended for the management or disposal of such materials. Areas where there was a one-time spill are not included.



Source: Donathan Krier, LANL

FIGURE 3 Mortandad Canyon Hydrogeologic and Contaminant Conceptual Model. LANL considers this canyon to be a significant source of groundwater contamination. Much scientific effort has been focused on understanding its hydrology.

According to LANL (Newman and Birdsell, 2006; Robinson, 2006), travel times *to the regional aquifer* from surface sources are a function of two factors: infiltration rate and hydrogeology.

- Travel times are in excess of 1000 years from mesas. In these areas downward percolation rates are typically <10 mm/yr, and few perched water bodies have been found.
- Travel times are on the order of decades in canyons where there is water from natural, municipal, or LANL discharges. In these "wet canyons," downward percolation rates can be on the order of 1000 mm/yr.
- There is slow percolation of water through the Bandelier Tuff.
- Fractured basalts may provide fast vertical and horizontal pathways through the vadose zone, with the potential to cause perched groundwater to move in

Plans and Practices for Groundwater Protection – Interim Report

unpredictable directions from beneath the wet canyons where infiltration originally occurred.

In the regional aquifer, groundwater flow is generally from west to east toward the Rio Grande. The aquifer contains waters of very different ages. Based on carbon-14 dating, some of the water is over 1000 years old. Tritium data show that there is also a component of very young water (<45 years). Water in the aquifer generally increases in age from west to east, and the deepest groundwaters typically show no indication of anthropogenic influence (Robinson, 2006).

Highlights of the workshop discussion on flowpaths included the following:

- The major liquid and solid waste sites and how well the LANL scientists believe they understand the movement of contaminants from these sites;
- The major flowpath conceptualizations for each of the major sources and how well the LANL scientists believe they understand the flowpaths;
- Numerical models of the vadose zone and regional aquifer and how well these models compare to the existing flow conceptualizations;
- Multi-phase simulations of water and vapor at one of the mesa-top disposal sites;
- Regional flow models and their use in evaluating the effectiveness of the existing groundwater monitoring system;
- The difficulty in interpreting aquifer test data for characterizing anisotropy and heterogeneities;
- Methods and utility of incorporating uncertainty into an analysis of contaminant transport;
- Long-term stewardship discussions, with LANL staff noting that plans for long-term stewardship are still in the developmental stages; and
- Remedial action plans for chromium in the groundwater.

#### **Monitoring and Data Quality**

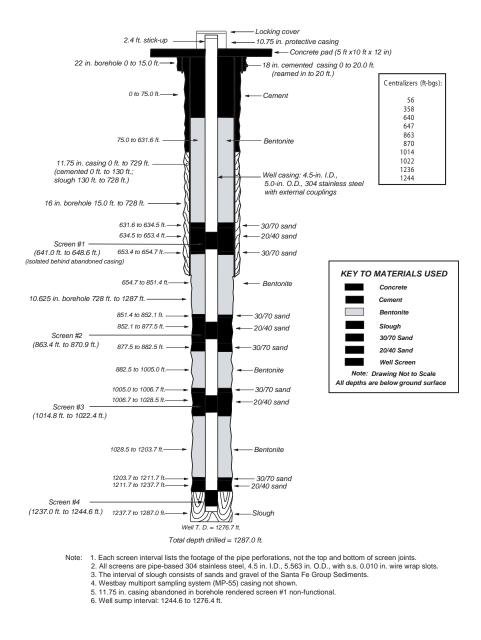
The U.S. Geological Survey began monitoring of water supply wells, observation wells, and springs around the Los Alamos site in 1949. A court decision in 1984 extended RCRA to DOE's chemically hazardous waste, and later that year the Hazardous Waste Amendments to RCRA further increased the stringency of RCRA requirements at DOE sites. In 1986 EPA clarified its jurisdiction for mixed waste (waste that contains both chemically hazardous and radioactive constituents) and determined that states must include mixed waste in RCRA authorizations.<sup>6</sup>

LANL received an EPA/NMED operating permit in 1989, which required monitoring of RCRA-regulated facilities. In 1995 NMED found LANL's groundwater characterization program to be inadequate and denied LANL a waiver from its groundwater monitoring requirements. Subsequently, LANL developed a Hydrogeologic Workplan (LANL, 1998) to refine its understanding of the site's hydrogeology in order to design an effective monitoring network. NMED approved the workplan in 1998.

<sup>&</sup>lt;sup>6</sup> See http://www.epa.gov/radiation/mixed-waste/mw\_pg4.htm

#### Plans and Practices for Groundwater Protection - Interim Report

Prior to the workplan LANL had seven regional aquifer wells, two deep borings, and two intermediate depth wells. By 2006 LANL had added 35 new regional aquifer wells and approximately 22 new intermediate-depth boreholes and wells (Broxton, 2006). Figure 4 illustrates a multi-screened water well as installed at the LANL site. Note that the well screens are the places where groundwater can enter the well; hence, the screens are the sampling points in each well.



Source: Donathan Krier, LANL

FIGURE 4 Diagram of a Multi-Screened Well. The well screens are locations at which groundwater can enter the well. Waters sampled from these screens are required to be representative of the native (unperturbed) groundwater in the formations surrounding the screened interval.

Copyright National Academy of Sciences. All rights reserved.

#### Plans and Practices for Groundwater Protection – Interim Report

In presentations to the committee LANL distinguished between "characterization" for the purposes of gaining basic knowledge and understanding, versus "monitoring"— surveillance of groundwater quality to ensure compliance with regulatory requirements. Under the workplan, groundwater wells were drilled into the regional aquifer to characterize both its hydrogeologic properties and characterize its contamination. However, drilling such wells is expensive (some \$1 million to 2 million each), so LANL has sought in a number of instances to use the same wells for both characterization and monitoring (Broxton, 2006).

LANL emphasized that well design, drilling methods, and well development particularly for the approximately 1000-foot-deep wells that reach the regional aquifer are evolving. This is especially true for well development, which is the part of the wellconstruction process intended to remove drilling fluids and repair damage done to the formation adjacent to the borehole wall by the well drilling. For monitoring wells, the goal is to restore the properties of the original formation, especially with respect to chemical conditions, porosity, and permeability (Broxton, 2006).

An expert advisory group (EAG) convened by LANL to assess its well drilling program concluded that challenges to well development are the following (Anderson et al., 2005):

- The wells are deep.
- The wells are small in diameter.
- The static water levels are deep.
- Some of the aquifer formations are tight (i.e., of low permeability) and yield little water.
- Multiple zones have substantially different piezometric heads.

Given these difficulties, the EAG concluded:

There is not one single approach that is guaranteed to produce ideal results....it likely will not be feasible to develop individual screen zones to "near perfect" conditions, as it might be possible in a large diameter, shallow well in a permeable aquifer with a high static water level. However,...it should be possible to obtain acceptable well development and reasonable results (Anderson, et al., 2005; as presented by Broxton, 2006).

Following the DOE inspector general's report (DOE, 2005), LANL undertook an analysis of the impacts of residual drilling fluids on the ability of the groundwater wells in the regional aquifer to provide representative measurements. Its purpose was to:

- Evaluate whether the well screens are producing data that are reliable and representative of the intermediate groundwater and regional aquifer;
- Provide a summary of the number of well screens that are producing reliable data and the number that are potentially impacted; and
- Of the impacted screens, identify those that appear to be cleaning up over time and those that are the most problematic (Simmons, 2006b).

#### Sidebar 4

#### LANL's Approach to Assessing the Quality of Data from Selected Well Screens

- Define conceptual models for effects of residual drilling fluid on water quality in screen intervals;
- Select geochemical indicators for these effects;
- Assess water samples against geochemical criteria;
- Note analytes that are not reliable or representative based on geochemical criteria; and
- Assign rating to each screen to indicate prognosis for providing reliable data indicative of pre-drilling conditions.
- Apply an independent statistical method (principal component analysis) to compare screens of wells drilled with fluids to non-fluid impacted groundwater data (e.g., springs, water supply wells).

Sources: LANL (2005a); Simmons (2006b).

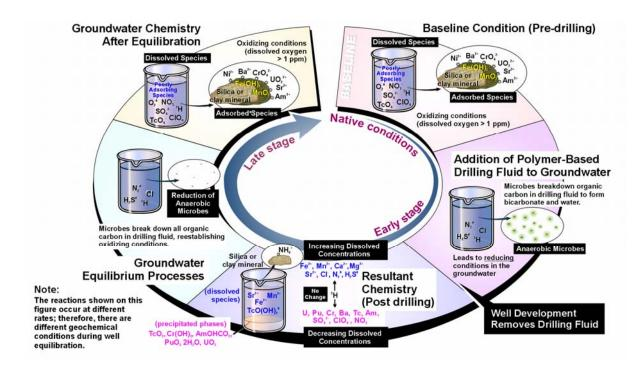
This Well Screen Analysis (LANL, 2005a) included 64 screens in 33 wells. It included effects of bentonite drilling mud (12 screens in 9 wells) and organic polymerbased additives to drilling fluids in all 64 screens (Simmons, 2006b). The approach LANL took in performing its analysis is summarized in Sidebar 4.

According to LANL's analysis, a third of the well screens provide very good chemical data. Single-screen wells show the least impact from residual drilling fluids. All 16 single-screen wells were rated good to very good according to LANL's assessment criteria. The majority of screens in multi-screened wells are impacted by residual drilling fluids. However, in many cases LANL would prefer to redevelop the existing wells that are not producing reliable data rather than to drill new wells, which LANL considers to be a more expensive option (Simmons, 2006b).

LANL acknowledged that bentonite drilling mud may be a source of inorganic salts and may sorb some metals, radionuclides, and organic species. Organic polymer additives used in drilling fluids may cause any or all of the following: (1) change the chemical reduction/oxidation (redox) environment around the screens, which may alter some of the chemical species that are being analyzed for in the groundwater; (2) dissolve some minerals and release adsorbed metals; and (3) provide a nutrient media for microbial growth (Simmons, 2006b). LANL's view of the possible effects of organic polymer additives on groundwater chemistry is depicted in Figure 5.

What LANL refers to as "interim monitoring" started in 2006. The current system of monitoring is considered interim because site characterization is not complete as defined in the Consent Order. Further, LANL agrees that some characterization wells may not be suitable for monitoring. LANL's goal, as prescribed by the Consent Order, is to transition to long-term groundwater monitoring in all watersheds throughout the site by 2015 (Dewart, 2006).

Plans and Practices for Groundwater Protection - Interim Report



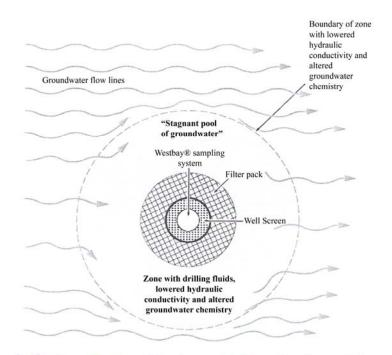
Source: Donathan Krier, LANL

FIGURE 5 Possible Effects of Drilling Fluids that Contain Organic-Polymer Additives. If these drilling fluids are not throughly removed from a monitoring well during its development, their biodegradation could affect the reduction/oxidation (redox) conditions of groundwater near the well screens. LANL believes that such an effect would be temporary so that the system would eventually return to its native (undisturbed) condition. Others disagree.

Robert Gilkeson made technical presentations to the committee that were generally critical of LANL's groundwater program. He found that previous failures and deficiencies in the program, such as those that led to the DOE inspector general's report, are being repeated, and he called for "independent validation and verification of LANL activities" by a company that is independent of DOE and approved by stakeholders (Gilkeson, 2006a).

In his presentation at the committee's second meeting, Mr. Gilkeson stated that bentonite clay and/or organic drilling additives had invaded the screened intervals in all of the LANL characterization wells. He illustrated (see Figure 6) how these materials can set up a reactive capture barrier that tends to remove contaminants from sampled groundwater, which would preclude use of the well for monitoring. He concluded that well development efforts are unlikely to be effective for removing this barrier. Mr.

#### Plans and Practices for Groundwater Protection - Interim Report



- In the Inner Region of the Anaerobic Zone Coatings of Carbonates and Sulfides Have Formed on the Aquifer Strata
- Sulfur and Iron-Oxidizing Bacteria Flourish at the Interface Between the Anaerobic and the Normal Aerobic Groundwater.
- The Bacteria Form Coatings on the Aquifer Strata of Iron Oxides, Manganese Oxides, and High Volume Hydrous Ferric Oxides.
- The Coatings have Exceptional Properties for Removing Contaminants from Water Produced from the Well. The Oxide Coatings are <u>Stable</u> as the Zone Returns to an Aerobic Chemistry.
- The Coatings Greatly Lower the Permeability of the Strata to Create a STAGNANT ZONE of Groundwater Surrounding the Well Screen that will be Present for the 50 Year Life of the Well.

Source: Gilkeson (2006a); also see Ford and Acree (2006)

FIGURE 6 Reactive Contaminant Capture Barrier that Surrounds the Screened Intervals in the LANL Characterization Wells. Geologist Robert Gilkeson described how drilling fluids could form a zone that removes contaminants from sampled groundwater. This would invalidate affected well screens as sampling points.

Gilkeson disagrees with LANL's view that natural processes can restore groundwater chemistry to its initial conditions after those conditions have been disturbed by organic drilling fluid additives (see Figure 5; also see Ford and Acree, 2006).

Mr. Gilkeson also noted that some installed wells are located relatively far from the contamination sources they would be intended to monitor (e.g., buried waste disposal at MDA G and MDA L). He singled out wells R-16, 20, 26, and 34 as not useful for

Plans and Practices for Groundwater Protection – Interim Report

monitoring.<sup>7</sup> He stated that some wells (e.g., R-15, 22, 25, 26) have cross-contaminated aquifers (Gilkeson, 2006a).

In his presentation at the committee's workshop, Mr. Gilkeson provided a summary of his reasons that many of LANL's wells that penetrate the regional aquifer and some perched aquifers do not produce reliable and representative water quality data:

- Drilling additives;
- Corrosion of iron well screens in the older wells;
- Construction errors that have plugged screens with bentonite clay;
- Dilution of contamination by very long well screens;
- Well screens in strata with low permeability rather than in strata with high permeability; and
- Well screens too deep below the water table of the regional aquifer.

As one case in point, Mr. Gilkeson described problems with well R-21, which the Well Screen Analysis report rated as "very good" in producing reliable and representative water samples. He noted the well is 1200 feet from Area L, which it is intended to monitor, whereas compliance with RCRA Subpart F would require a cluster of monitoring wells directly along the downgradient boundary of buried waste in Area L. Further, he noted that the top of the 20-foot-long screen in well R-21 is located 87 feet below the water table, whereas RCRA Subpart F requires that well screens be no longer than 10 feet and be located in permeable strata near the water table (Gilkeson, 2006b).

Highlights of the workshop discussions on monitoring and data quality included the following:

- The continuing evolution of processes for monitoring and establishing the quality of the data;
- Impetus to the current monitoring program by the Consent Order and other requirements;
- Monitoring to protect supply wells and to provide data for model validation and connection to sources;
- Issues with analytical data quality from previous and current sampling activities (legacy sampling) as well as with proposals for future monitoring,
- Monitoring for long-term stewardship and remediation under the Consent Order—including methods to identify additional well locations for withincanyon characterization and methods to develop site-wide plans, and application of innovative technologies used or developed at other DOE facilities; and
- The need for decision-making processes that include all stakeholders.

<sup>&</sup>lt;sup>7</sup> "R" designates wells that are drilled into the regional aquifer, which is approximately 1000 feet deep.

Plans and Practices for Groundwater Protection - Interim Report

#### FUTURE PLANS FOR THIS STUDY

The committee's information gathering is substantially completed. The remaining study period and meetings will be used primarily for deliberation, developing consensus on the findings and recommendations requested in the task statement, and producing the final report. According to National Academies' practices, the committee's conclusions and recommendations will be available only after the draft report has completed Academies review and the finalized draft has been approved for public release, which is scheduled for May 2007.

## References

- Alvarez, R., and J. Arends. 2000. Fire, Earth and Water: An Assessment of the Environmental, Safety, and Health Impacts of the Cerro Grande Fire on Los Alamos National Laboratory, a Department of Energy Facility. Concerned Citizens for Nuclear Safety and the Nuclear Policy Project. Available at <u>http://www.nuclearactive.org/docs/CerroGrandeindex.html</u>
- Anderson, E.L., et al. 2005. External Advisory Group (EAG) Final Report to the Program Management of the Hydrogeologic Workplan Los Alamos National Laboratory. Los Alamos, New Mexico: Los Alamos National Laboratory. June 30.
- Bearzi, J. 2006. Los Alamos National Laboratory Order on Consent. Presentation to the Committee for the Technical Assessment of Environmental Programs at the Los Alamos National Laboratory, May 16, Santa Fe, New Mexico.
- Birdsell, K., et al. 2006. Selected Key Liquid-Outfall Contaminant Sources from Los Alamos National Laboratory. Discussion paper presented to the Committee for the Technical Assessment of Environmental Programs at the Los Alamos National Laboratory, August 14, Santa Fe, New Mexico.
- Broxton, D. 2006. A Brief History of Drilling for the Hydrogeologic Workplan at LANL. Presentation to the Committee for the Technical Assessment of Environmental Programs at the Los Alamos National Laboratory, May 16, Santa Fe, New Mexico.
- Dewart, J. 2006. Current Knowledge and Status of Groundwater Protection at LANL: A Framework and Definitions for the Workshop Sessions. Presentation to the Committee for the Technical Assessment of Environmental Programs at the Los Alamos National Laboratory, August 14, Santa Fe, New Mexico.
- DOE (Department of Energy). 2005. Inspection Report: Characterization Wells at Los Alamos National Laboratory. DOE/IG-0703. Washington, D.C.: DOE Office of Inspector General. September.

- Ford, R., and S.D. Acree. 2006. Memorandum to Richard Mayer: Los Alamos National Laboratory, Los Alamos, NM (05RC06-001) Well Screen Analysis Report (LA-UR-05-8615). Ada, Oklahoma: United States Environmental Protection Agency, Office of Research and Development. February 16.
- Gilkeson, R.H. 2006a. The Nature of the Problem with the Activities at LANL to Investigate Ground Water Contamination. Presentation to the Committee for the Technical Assessment of Environmental Programs at the Los Alamos National Laboratory, May 16, Santa Fe, New Mexico.
- Gilkeson, R.H. 2006b. What is Groundwater Protection for LANL Waste? Discussion material presented to the Committee for the Technical Assessment of Environmental Programs at the Los Alamos National Laboratory, August 14, Santa Fe, New Mexico.
- Katzman, D. 2006. A Review of Key Groundwater Contaminant Sources at Los Alamos. Presentation to the Committee for the Technical Assessment of Environmental Programs at the Los Alamos National Laboratory, May 16, Santa Fe, New Mexico.
- Kersting, A.B., D.W. Efurd, D.L. Finnegan, D.J. Rokop, D.K. Smith, and J.L. Thompson. 1999. Migration of plutonium in groundwater at the Nevada Test Site. Nature 396:56-59.
- LANL (Los Alamos National Laboratory). 1998. Hydrogeologic Work Plan. 59599. Los Alamos, New Mexico: Los Alamos National Laboratory. May 22.
- LANL. 2005a. Well Screen Analysis Report. LA-UR-05-8615/ER2005-0841. Los Alamos, New Mexico: Environmental Stewardship Division-Environmental Remediation and Surveillance Program. November.
- LANL. 2005b. Environmental Surveillance at Los Alamos during 2004. LA-14239-ENV. Los Alamos, New Mexico: Environmental Stewardship Division-Environmental Remediation and Surveillance Program. September.
- Newman, B.D., and K. H. Birdsell. 2006. Vadose-Zone Hydrology of the Pajarito Plateau. Presentation to the Committee for the Technical Assessment of Environmental Programs at the Los Alamos National Laboratory, May 16, Santa Fe, New Mexico.
- Novikov, A.P., et al. 2006. Colloid Transport of Plutonium in the Far-Field of the Mayak Production Association, Russia. Science 314:638-641.
- Penrose, W.R., W.L. Polzer, E.H. Essington, D.M. Nelson, and KA. Orlandini. 1990. Mobility of Plutonium and Americium Through a Shallow Aquifer in a Semiarid Region. Environ. Sci. Technol. 24:228-234.

Plans and Practices for Groundwater Protection - Interim Report

- Robinson, B.A. 2006. Site-Wide Hydrology. Presentation to the Committee for the Technical Assessment of Environmental Programs at the Los Alamos National Laboratory, March 23, Santa Fe, New Mexico.
- Rogers, D.B. 2006a. LANL Groundwater Contaminants: Sources and Transport. Presentation to the Committee for the Technical Assessment of Environmental Programs at the Los Alamos National Laboratory, March 23, Santa Fe, New Mexico.
- Rogers, D.B. 2006b. Control of Groundwater Contamination Sources. Presentation to the Committee for the Technical Assessment of Environmental Programs at the Los Alamos National Laboratory, March 24, Santa Fe, New Mexico.
- Simmons, A. 2006a. Supplemental information on naturally occuring contaminants at LANL. E-mail from Ardyth Simmons to John Wiley. September 28, 2006.
- Simmons, A. 2006b. Groundwater Data Adequacy Project. Presentation to the Committee for the Technical Assessment of Environmental Programs at the Los Alamos National Laboratory, March 24, Santa Fe, New Mexico.
- Vaniman, D. 2006. Site-Wide Geology of Los Alamos National Laboratory.
   Presentation to the Committee for the Technical Assessment of Environmental
   Programs at the Los Alamos National Laboratory, March 23, Santa Fe, New Mexico.

# Appendix A

# Presentations to the Committee

#### Santa Fe, New Mexico, March 23-24, 2006

Welcome, Mat Johansen, NNSA Los Alamos Site Office

History of LANL, John Rhoades, Bradbury Science Museum

Site-wide Geology of Los Alamos National Laboratory, David Vaniman, LANL

Site-wide Hydrology, Bruce Robinson, LANL-ENV

LANL Groundwater Contaminants: Sources and Transport, David Rogers, LANL-ENV

DOE Request for Specific Questions to be Addressed by NAS, Mat Johansen, NNSA Los Alamos Site Office

Public comments

Groundwater Monitoring at Los Alamos National Laboratory, Armand Groffman, LANL

Groundwater Data Adequacy Project, Ardyth Simmons, LANL-ENV

Control of Groundwater Contamination Sources, David Rogers, LANL-ENV

Evaluation and Decision-Making for Radionuclides at Environmental Restoration Sites, Danny Katzman, LANL

Perspectives on this Study from the Northern New Mexico Citizens' Advisory Board, J.D. Campbell, NNMCAB

Perspectives on this Study from the San Ildefonso Pueblo, Neil Weber, San Ildefonso Pueblo

Plans and Practices for Groundwater Protection - Interim Report

Perspectives on this Study from the New Mexico Environment Department, James Bearzi, NMED

Public comments

#### Santa Fe, New Mexico, May 16-18, 2006

Improving LANL's Groundwater Monitoring and Analysis Program, Robert Gilkeson, Registered Geologist

Overview of the LANL Consent Order, James Bearzi, NMED

Summary of LANL Groundwater Issues of Regulatory Importance, James Bearzi, NMED

A Brief History of Drilling for the Hydrogeologic Workplan at LANL, Dave Broxton, LANL

Vadose-Zone Hydrology of the Pajarito Plateau, Brent Newman and Kay Birdsell, LANL

Sources of Deep Groundwater Contamination, Danny Katzman, LANL

Review of documents to be provided to the NAS panel, DOE/LANL Staff

Comments from the Northern New Mexico Citizens Advisory Board, J.D. Campbell, NNMCAB

Public comments

San Ildefonso Pueblo Site Visit

LANL Site Visit

Groundwater forum poster session at Dwayne Smith Auditorium in Los Alamos

#### Santa Fe, New Mexico, August 14–16, 2006

LANL's Environmental Programs: Overview and Objectives, Andy Phelps, LANL

Current Knowledge and Status of Groundwater Protection at LANL: A Framework and Definitions for the Workshop Sessions, Jean Dewart, LANL

Public comments

RACER: Tools and a Process to Guide Decisions Made about Risk Reduction at Los Alamos National Laboratory, John Till, Risk Assessment Corporation 30 Plans and Practices for Groundwater Protection – Interim Report

LANL Decision Support Process (LDSP) Description for Groundwater Contaminants, Chris EchoHawk, LANL

Invited Perspectives from Northern New Mexico Citizen Advisory Board, J.D. Campbell, NNMCAB

Invited Perspectives from Pueblo de San Ildefonso, Neil Weber, Pueblo de San Ildefonso

Invited Perspectives from Concerned Citizens for Nuclear Safety, Joni Arends, CCNS

Invited Perspectives from Department of Energy, Mat Johansen, DOE

Invited Perspectives from Environmental Protection Agency, Richard Mayer, EPA

Invited Perspectives from New Mexico Environment Department, James Bearzi, NMED

Public comments

## Appendix B

## **Committee Biographies**

#### CHAIRMAN

**Larry W. Lake** (NAE) holds the W.A. Moncrief Centennial Endowed Chair in petroleum and geosystems engineering at the University of Texas, Austin. Dr. Lake is an expert in modeling flow in porous media. He chaired the Department of Petroleum Engineering at the University of Texas, Austin, from 1989 to 1997. His approximately 200 publications deal with the permeability characteristics of near-surface as well as deep geological formations and include uranium leaching. In addition to his research, he has served as a consultant to major national and international companies and taught specialized short courses throughout the United States and abroad. He served on committees of the National Research Council's Board on Earth Sciences and Resources and Board on Energy and Environmental Systems. Dr. Lake was elected to the National Academy of Engineering in 1997. He received a B.S.E. degree from Arizona State University and a Ph.D. degree from Rice University, both in chemical engineering.

#### VICE CHAIRMAN

**Rodney C. Ewing** is the Donald R. Peacor Collegiate Professor in the Department of Geological Sciences with joint appointments in the Departments of Nuclear Engineering and Radiological Sciences and Materials Science and Engineering at the University of Michigan. Dr. Ewing is an expert in geology and hydrology, and he has a broad knowledge of radioactive waste issues. Prior to his appointment at Michigan, he was Regents' Professor in the Department of Earth and Planetary Sciences at the University of New Mexico. Dr. Ewing has served on several National Research Council committees and was appointed to the Nuclear and Radiation Studies Board (formerly Board on Radioactive Waste Management) in 2001. He is a fellow of the American Association for the Advancement of Science, the Geological Society of America, and the Mineralogical Society of America. Dr. Ewing received M.S. and Ph.D. degrees in geology from Stanford University.

Plans and Practices for Groundwater Protection - Interim Report

#### **COMMITTEE MEMBERS**

**Deanna S. Durnford** is a professor in the Department of Civil Engineering at Colorado State University. Dr. Durnford is an expert in groundwater contaminant hydrology, mechanics of unsaturated and multiphase flow, and movement of water and contaminants. She has developed a model of complex flow scenarios in confined and unconfined aquifers, which accounts for pumping well partial penetration, well-skin effects, and well-bore storage. Dr. Durnford has done consulting work for several major corporations and has an extensive list of publications. She is a fellow of the American Society of Civil Engineers, and a member of the American Geophysical Union and the National Groundwater Association. Dr. Durnford received a B.S. degree in mathematics from the University of Wisconsin, Platteville, and M.S. and Ph.D. degrees in civil engineering from Colorado State University.

**Rolf U. Halden** is an assistant professor in the Johns Hopkins Bloomberg School of Public Health, Department of Environmental Health Sciences. Dr. Halden is an expert in analyzing pollutants in water, determining their source, and estimating their health risks. In his research, Dr. Halden uses a variety of advanced methods for sampling and analysis of organic and inorganic pollutants, along with mass balance calculations, to track pollutants from their point of release to a given receptor. He served on the Maryland State Water Quality Advisory Committee from 2003 to 2005 and was an invited delegate to the Congress on Emerging Contaminants held in Washington, D.C., in 2005. Dr. Halden received an M.S. degree in biology from the Technical University, Braunschweig, Germany, and M.S. and Ph.D. degrees in civil engineering from the University of Minnesota.

**Inez Hua** is an associate professor of civil engineering and the founding interim head of the Division of Environmental and Ecological Engineering at Purdue University. Dr. Hua is an expert in water treatment, fate and transport of chemical contaminants, inorganic and organic environmental chemistry, and groundwater and soil remediation. Three of her current research projects deal with contaminant detection and remediation. She has held temporary appointments with the Environmental Protection Agency and the National Aeronautics and Space Administration. Dr. Hua received a B.A. degree in biochemistry from the University of California, Berkeley, and M.S. and Ph.D. degrees in environmental science and engineering from the California Institute of Technology.

**Annie B. Kersting** is director of the Glenn T. Seaborg Institute at Lawrence Livermore National Laboratory. Dr. Kersting is an expert in isotope geochemistry and environmental chemistry. Her current research focuses on geochemical mechanisms that control actinide transport in the soil and groundwater, with special interest in how nanoparticles facilitate transport of contaminants in both saturated and unsaturated systems. She served as a scientific advisor on the Actinide Migration Committee for Rocky Flats from 2000 to 2003. She received a B.A. degree in geology from the University of California, Berkeley, and M.S. and Ph.D. degrees from the University of Michigan, both in geochemistry. Plans and Practices for Groundwater Protection – Interim Report

Anthony J. Knepp is a senior engineer and project manager at YAHSGS LLC, a technology management consulting firm located in Richland, Washington. Before joining YAHSGS in 2004, he had more than 20 years of experience at the Department of Energy's (DOE's) Hanford site. Mr. Knepp is an expert in regulatory documentation and negotiations for both federal and state environmental statutes and their implementing regulations, including RCRA, CERCLA, CWA, SDWA, NEPA, DOE Order 435.1, and others. He also has extensive experience with hazardous, radioactive, and mixed waste cleanups; site characterization; and groundwater investigations and remediation (with DOE from 1985 to 1989 and subsequently with Hanford site contractors). Mr. Knepp received a B.S degree in engineering from Johns Hopkins University and an M.S. degree in environmental engineering from Clemson University.

**Christopher J. Murray** is a staff scientist in the Applied Geology and Geochemistry group at Pacific Northwest National Laboratory where he leads a group of geostatisticians. Dr. Murray is an expert in applying statistics to problems of assessing subsurface contamination. His work focuses on resolving two questions: "Does a network of monitoring wells provide adequate sampling capability to understand and account for the heterogeneity in the subsurface hydrogeology?" and "Are the well-sampling data statistically valid?" Most of his work has involved the Hanford site; in addition, he has done work applied to mapping contaminated sediments off the coast of Southern California. Dr. Murray has more than 20 peer-reviewed publications and has given numerous lectures on his research. He received his B.A. and M.S. degrees in geology from the University of Montana and a Ph.D. degree in applied earth sciences from Stanford University.

**Kenneth A. Rainwater** is a professor of civil engineering, with a joint appointment in geosciences, and director of the Water Resources Center at Texas Tech University. Dr. Rainwater is an expert in groundwater sampling and well construction and groundwater modeling and monitoring. He has been an expert witness on environmental contamination, water rights issues, and groundwater well field design and management, and he has peer reviewed groundwater modeling and risk assessment at the Pantex nuclear weapons site near Amarillo, Texas. He is a member of the American Society of Civil Engineers, the American Geophysical Union, and the Universities Council on Water Resources. Dr. Rainwater received a B.S. degree in civil engineering from Rice University and M.S. and Ph.D. degrees in water resources from the University of Texas, Austin.

**Arthur W. Ray** has his own consulting firm, Wiley Environmental Strategies, specializing in development of proposed public policy, standards, legislation, and regulations; promotion of innovative technologies; and environmental justice, brownfields, and sustainability. Mr. Ray is an expert in the aforementioned areas. Before starting his own firm in 2003, he was Exelon Generation Corporation's assistant general counsel for environmental matters. From 1995 to 2001, he was deputy secretary of the Maryland Department of the Environment. He has done pro bono work for community groups and environmental organizations in New Mexico, including the Southwest Organizing Project and the Southwest Network for Economic and Environmental Justice, and has served as a guest lecturer at the University of New

Mexico. Mr. Ray received a B.A. degree in psychology from Brown University and a J.D. degree from George Washington University.

**John R. Smith** is section head of environmental health and safety (EHS) science and technology for Aluminum Company of America (Alcoa) and adjunct associate professor in civil and environmental engineering at Carnegie-Mellon University. At Alcoa his responsibilities include early application of cost-effective and innovative solutions to address EHS issues throughout Alcoa worldwide. Dr. Smith is an expert in remediation of both operating and closed facilities, including environmental fate and transport, application of innovative remedial technologies, and risk-based remedial approaches. Dr. Smith received a B.S. degree in civil engineering and an M.S. degree in civil and environmental engineering from the State University of New York (SUNY), Buffalo, and a Ph.D. degree in civil and environmental engineering from Carnegie-Mellon University.